

# CAPSTONE LUNAR MISSION

PRESS KIT | NET 13 JUNE 2022

Rocket Lab USA, Inc. rocketlabusa.com



#### TO THE

# MOON

#### CAPSTONE™ MISSION INFORMATION



LAUNCH VEHICLE

### ELECTRON

and Photon Spacecraft



LAUNCH SITE

LC-1 B

Mahia, New Zealand



#### ORBIT

NEAR RECTILINEAR HALO ORBIT OF EARTH'S MOON



#### MISSION PARTNERS

NASA, ADVANCED SPACE, TERRAN ORBITAL



#### PAYLOAD MASS

CAPSTONE SPACECRAFT:

(~25 KG)

TOTAL LIFT MASS WITH LUNAR PHOTON:

661 LBS



SATELLITES

٦



#### LAUNCH WINDOW

#### June 13 - June 22

The target lift-off time will shift several minutes earlier on each day of the launch window.



#### DAILY LAUNCH OPPORTUNITY

итс	
13 Jun	09:03
14 Jun	09:00
15 Jun	O8:56
16 Jun	08:52
17 Jun	08:48
18 Jun	08:40
19 Jun	08:23
20 Jun	08:02
21 Jun	08:09
22 Jun	O8:12

NZST		
13 Jun	21:03	
14 Jun	21:00	
15 Jun	20:56	
16 Jun	20:52	
17 Jun	20:48	
18 Jun	20:40	
19 Jun	20:23	
20 Jun	20:02	
21 Jun	20:09	
22 Jun	20:12	

PDT	
13 Jun	02:03
14 Jun	02:00
15 Jun	O1:56
16 Jun	O1:52
17 Jun	O1:48
18 Jun	01:40
19 Jun	O1:23
20 Jun	01:02
21 Jun	01:09
22 Jun	O1:12

EDT		
13 Jun	05:03	
14 Jun	05:00	
15 Jun	04:56	
16 Jun	04:52	
17 Jun	04:48	
18 Jun	04:40	
19 Jun	04:23	
20 Jun	04:02	
21 Jun	04:09	
22 Jun	04:12	



# CHARTING A NEW PATH TO THE MOON

Rocket Lab is launching the Cislunar Autonomous Positioning System Technology Operations and Navigation Experiment, also known as CAPSTONE.


This pathfinding 55-pound CubeSat, designed and built by Tyvak Nano-Satellite Systems, Inc., a Terran Orbital Corporation, and owned and operated by Advanced Space, will be the first spacecraft to test the Near Rectilinear Halo Orbit (NRHO) around the Moon, paving the way for future exploration of the lunar surface.

Researchers expect this orbit to be a gravitational sweet spot in space – where the pull of gravity from Earth and the Moon interact to allow for a nearly-stable orbit – allowing physics to do most of the work of keeping a spacecraft in lunar orbit. NASA has big plans for this orbit. The agency hopes to park bigger

spacecraft – including the lunar-orbiting space station Gateway – in a NRHO around the Moon, providing astronauts with a base from which to descend to the lunar surface as part of the Artemis program.

The orbit will bring CAPSTONE within 1,000 miles of one lunar pole on its near pass and 43,500 miles from the other pole at its peak every seven days, requiring less propulsion capability for spacecraft flying to and from the Moon's surface than other circular orbits.

CAPSTONE is expected to orbit this area around the Moon for at least six months to understand the characteristics of the orbit. Specifically, it will validate the propulsion requirements for maintaining its orbit as predicted by NASA's models and gain operational experience, reducing logistical uncertainties. It will also demonstrate innovative navigation solutions including spacecraft-to-spacecraft navigation and one-way ranging capabilities with Earth ground stations. For future lunar mission communications needs, the NRHO provides the advantage of an unobstructed view of Earth in addition to coverage of the lunar South Pole.



## MISSION OBJECTIVES



Verify the characteristics of a cis-lunar Near Rectilinear Halo Orbit for future spacecraft



Demonstrate spacecraft-tospacecraft navigation services that allow future spacecraft to determine their location relative to the Moon without relying exclusively on tracking from Earth



Demonstrate entering and maintaining this unique orbit that provides a highly efficient path to the Moon's surface and back




Demonstrate one-way ranging technique using Deep Space Network (DSN) signals and a Chip Scale Atomic Clock, which allows many users around the Moon to determine position and navigation.




Lay a foundation for commercial support of future lunar operations



Gain experience with small dedicated launches of CubeSats beyond low-Earth orbit, to the Moon, and beyond




# FLY ME TO THE MOON, AS EFFICIENTLY AS POSSIBLE



Rocket Lab launches typically deploy spacecraft to orbits between 500 – 1,200 km altitude above Earth's surface. This time, we're combining Electron and Photon to send a spacecraft a little bit further than usual. Some 1.3 million km further.


CAPSTONE will be launched to an initial low Earth orbit by Rocket Lab's Electron launch vehicle and then placed on a ballistic lunar transfer by Rocket Lab's Lunar Photon spacecraft bus. Unlike the Apollo lunar missions of the 1960s and 70s, which took a free return trajectory to the Moon, this fuel efficient ballistic lunar transfer makes it possible to send CAPSTONE on its way to such a distant orbit using a small launch vehicle.

### TIMELINE OF LAUNCH EVENTS



#### THE LAUNCH

- 1 Electron lifts off from Launch Complex 1 with CAPSTONE integrated onto the Photon spacecraft bus inside the fairing.
- Around nine minutes after lift-off, Electron's second stage will separate from Photon, placing the spacecraft bus and its CAPSTONE payload into an initial low Earth orbit at an altitude of 165km.
- From this initial parking orbit, Photon's HyperCurie engine will perform a series of orbit raising maneuvers over five days. The HyperCurie engine will ignite periodically to increase Photon's velocity, stretching its orbit into a prominent ellipse around Earth.
- Six days after launch, HyperCurie will ignite one final time, accelerating Photon to 24,500 mph (39,500 km/h) enabling it to escape low-Earth orbit and set CAPSTONE on a course for the Moon.
- Within 20 minutes of the final burn, Photon will release CAPSTONE into space for the first leg of the CubeSat's solo flight. CAPSTONE's journey to NRHO is expected to take around four months from this point. CAPSTONE's low-energy cruise will by punctuated by a series of planned trajectory correction maneuvers. At critical junctures, CAPSTONE's team at Advanced Space's mission operations center will command the spacecraft to fire its thrusters to adjust course.



- Assisted by the Sun's gravity, CAPSTONE will reach an altitude of 810,000 miles (1.3 million km) from Earth more than three times the distance between the Earth and the Moon before being pulled back towards the Earth-Moon system.
  - Once successfully inserted into the orbit, CAPSTONE is expected to remain there for at least six months, allowing NASA to study the orbit dynamics.



### MORE ABOUT CAPSTONE

## Visualize CAPSTONE's Flight in Real Time

NASA invites the public to follow CAPSTONE's journey live using NASA's Eyes on the Solar System interactive realtime 3D data visualization. Starting about one week after launch and throughout CAPSTONE's mission, you can virtually ride along with the CubeSat with NASA's Eyes.

The simulated view of our solar system runs on real data in the app. The positions of solar system objects – planets, moons and spacecraft – are shown where they are right now. This visualization is a mobile–friendly version of NASA's Eyes software that runs directly through a web browsers.

#### **Learn More About CAPSTONE:**

NASA.gov/capstone

CAPSTONE Charts a New Path for NASA's Moon-Orbiting Space Station | NASA

<u>NASA — CAPSTONE: Testing a Path</u> to the Moon (tumblr.com)

### MISSION PARTNERS

### **NASA**

NASA: CAPSTONE's development is supported by the Space Technology Mission Directorate via the Small Spacecraft Technology and Small Business Innovation Research programs at NASA's Ames Research Center in California's Silicon Valley. The Artemis Campaign Development Division within NASA's **Exploration Systems Development Mission** Directorate supports the launch and mission operations. NASA's Launch Services Program at Kennedy Space Center in Florida is responsible for launch management. NASA's Jet Propulsion Laboratory supported the communication, tracking, and telemetry downlink via NASA's Deep Space Network, Iris radio design and groundbreaking 1-way navigation algorithms.



**Rocket Lab USA, Inc.:** Launch provider launching CAPSTONE on the Electron launch vehicle and Photon spacecraft bus.



Advanced Space: Owner and operator of the CAPSTONE mission. Developers of the proprietary CAPS, Cislunar Autonomous Positioning System, technology being demonstrated using peer-to-peer navigation.



Tyvak Nano-Satellite Systems, Inc., a Terran Orbital Corporation: Spacecraft design, development and implementation, hardware manufacturing, assembly, testing and mission operations support.



Stellar Exploration: Propulsion subsystem provider.



Orion Space Solutions (formerly Astra): Chip Scale Atomic Clock (CSAC) hardware provider necessary for the 1-way ranging experiment.



Space Dynamics Lab (SDL): Iris radio and navigation firmware provider.



Tethers Unlimited, Inc.: Cross Link radio provider.







The mission is also supported by Space Exploration Engineering (mission design and flight dynamics expertise), Swedish Space Corporation (ground station support), and KSAT (ground station support).

# LAUNCH VEHICLE: **electron**

#### **OVERALL**

#### **LENGTH**

18m

#### DIAMETER (MAX)

1.2m

#### **STAGES**

2 + Photon Lunar

#### **VEHICLE MASS (LIFT-OFF)**

13,000kg

#### MATERIAL/STRUCTURE

Carbon Fiber Composite/Monocoque

#### **PROPELLANT**

LOX/Kerosene

#### PAYLOAD

#### **NOMINAL PAYLOAD**

200kg / 440lbm To 500km SSO

#### **FAIRING DIAMETER**

1.2m

#### **FAIRING HEIGHT**

2.5m

#### **FAIRING SEP SYSTEM**

Pneumatic Unlocking, Springs

#### STAGE 2

#### **PROPULSION**

1x Rutherford Vacuum Engine

#### THRUST

5800 LBF Vacuum

#### ISP

343 Sec

#### INTERSTAGE

#### **SEPARATION SYSTEM**

Pneumatic Pusher

#### STAGE 1

#### **PROPULSION**

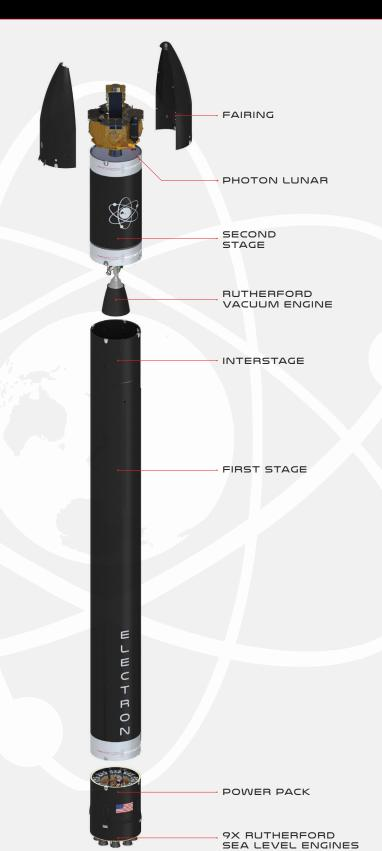
9x Rutherford Sea Level Engines

#### **THRUST**

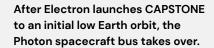
5600 LBF Sea Level (Per Engine)

#### **ISP**


311 Sec



### SPACECRAFT **PHOTON**



CAPSTONE will be integrated onto Photon, a highly capable spacecraft based on the heritage Electron Kick Stage. Photon provides inspace propulsion, communications, power, and high-accuracy attitude determination and control, supporting CAPSTONE for six days after launch during the orbit raising maneuvers. Photon's HyperCurie engine will provide the final push to help CAPSTONE escape Earth's orbit, setting it on a ballistic lunar transfer to achieve the NRHO.



#### CAPSTONE SATELLITE

SOLAR PANELS

FUEL TANKS

#### OVERALL

#### Photon Lunar Dry Mass 55kg / 121 lbs

Vol/Dimension 1.4 m x 1.1 m x 1.0 m

#### Propulsion

Bipropellant, pump-fed 3D printed HyperCurie engine, >3.2 km/sec delta-V



# VIEWING A LAUNCH ONLINE



#### LIVE STREAM LINKS

The livestream is viewable at:

rocketlabusa.com/live-stream

Webcast will be live approx. T-20 minutes

#### LAUNCH FOOTAGE & IMAGES

Images and footage of the 'CAPSTONE' launch will be available shortly after a successful mission at:

rocketlabusa.com/about-us/updates/linkto-rocket-lab-imagery-and-video

flickr.com/photos/rocketlab

#### UPDATES

For information on launch day visit:

rocketlabusa.com/next-mission

#### FOLLOW ROCKET LAB

**■** @RocketLab

f facebook.com/RocketLabUSA

# VIEWING A LAUNCH IN PERSON

#### LOCATION

Wairoa District Council has allocated a rocket launch viewing area for the public near Nuhaka, accessible via Blucks Pit Road. Scrubs and postponements are likely during launch windows, so visitors to the Blucks Pit viewing site should anticipate multiple postponements, sometimes across several days.

#### MORE INFORMATION VISIT

visitwairoa.co.nz/welcome-to-wairoa/ space-coast-new-zealand



# VIEWING A LAUNCH IN PERSON

Watching launch from Blucks Pit, you can expect launch views similar to the examples below.

Credit Joseph Baxter.





### LAUNCH VISIBILITY MAP

WHEN AND WHERE TO SPOT THE LAUNCH



Marker	Mission Time
1	T+ 01:00
2	T+ 01:30
3	T+ 02:00
4	T+ 02:30
5	T+ 03:00
6	T+ 03:30
7	T+ 04:00
8	T+ 04:30
9	T+ 05:00
10	T+ 05:30
(11)	T+ 06:00
(12)	T+ 06:30
(13)	T+ 07:00

Note: Visibility within circle specified by mission time



